130,41 ACRES DOUGLAS COUNTY LAND - TUESDAY, NOVEMBER 29TH AT 10:30AM -



"We Sell The Earth And Everything On It!" 800.251.3111 | Marion, SD | WiemanAuction.com Wieman Land & Auction Inc., 44628 SD HWY 44, Marion SD 57043



130.41 ACRES OF GARFIELD TOWNSHIP DOUGLAS COUNTY LAND AT AUCTION

We will offer the following farmland at auction in the Corsica City Hall, Community Room at 355 E. Main St., Corsica SD on:

TUESDAY, NOVEMBER 29TH 10:30 AM

It is our privilege to offer this desirable & highly productive farmland. The new buyer will have the right to farm this tract for the 2023 crop year. This is an excellent opportunity to acquire a powerful tract of farmland that would be a great addition for any farmer/operator or investor. Come check out the possibilities!

LAND LOCATION: From Corsica SD, 7 miles East, 5 miles North & 1 mile East or from Mt. Vernon exit on I-90 go 13 ½ miles South & ½ mile East

LEGAL: Government Lots 3 & 4 and the S ½ NW ¼ except the East 7 rods thereof in Section 12-100-63, Douglas County, South Dakota

- This 130.41 acres (+ / -) of unimproved farmland has approx. 121.79 acres tillable with the balance in trees and road right of way.
- The predominate soil types are Clarno-Bonilla Loam, Prosper-Tetonka Complex, Tetonka Silt Loam, Houdek-Stickney Complex, Clarno-Ethan-Prosper Loam with a weighted soil productivity rating of 85.2.
- 101.45 of tillable acres are Clarno Bonilla loams with a productivity index of 88!
- This is a great tract of land with good access, powerful soils, and predictable yields.
- The annual real estate taxes are \$2,561.50. Located in the Corsica School District 21-2.

TERMS: Cash sale with 10% nonrefundable down payment the date of sale and the balance on December 30, 2022. Title will be passed by Warranty Deed. Owner's Title Insurance will be utilized with cost split 50/50 between buyer and seller. The closing fee will also be split 50/50 between buyer and sellers. Full possession for the 2023 crop year, but the new buyer will have to reimburse the former tenant (Elder Herman) \$1500. for 40 acres of winter wheat that was seeded. Sellers will pay the 2022 RE Taxes. Sold subject to confirmation by the owners. Wieman Land & Auction Co. and Hubner Auction & Realty are representing the sellers in this transaction. Auction will be streamed live on www.wiemanbid2buy.com If you are unable to attend the auction, call 605-366-3369 to bid.

Note: If a land purchase is in your plans – please check out this great tract. We invite you to view this parcel of land at your convenience. For an information packet, go to <u>www.wiemanauction.com</u> or call our office at 800-251-3111. Auction will be held in the Corsica City Hall, Community Room at 355 E. Main St., Corsica SD. Come prepared to buy!

ALEXANDRA (SANDY) ADAMS - CRAIG & NANCY MEINKE - RANDY MEINKE, OWNERS

Wieman Land & Auction Co., Inc. and Hubner Auction & Realty Marion SD 800-251-3111 Avon SD 605-660-1867 Rich, Kevin, Ryan, Mike & Derek Wieman, Nathan Timmermans & Gregg Hubner Davison County Title Mitchell SD Closing Agent

Aerial Map



Field borders provided by Farm Service Agency as of 5/21/2008.





Common Land Unit Tract Boundary

- Non-Cropland
- Wetland Determination Identifiers
- Restricted Use
- V Limited Restrictions
- Exempt from Conservation Compliance Provisions

Unless otherwise noted, crops listed below are: Non-irrigated Producer initial Intended for Grain Date Corn = Yellow Soybeans = Common Wheat - HRS or HRW Sunflowers = Oil or Non-oil

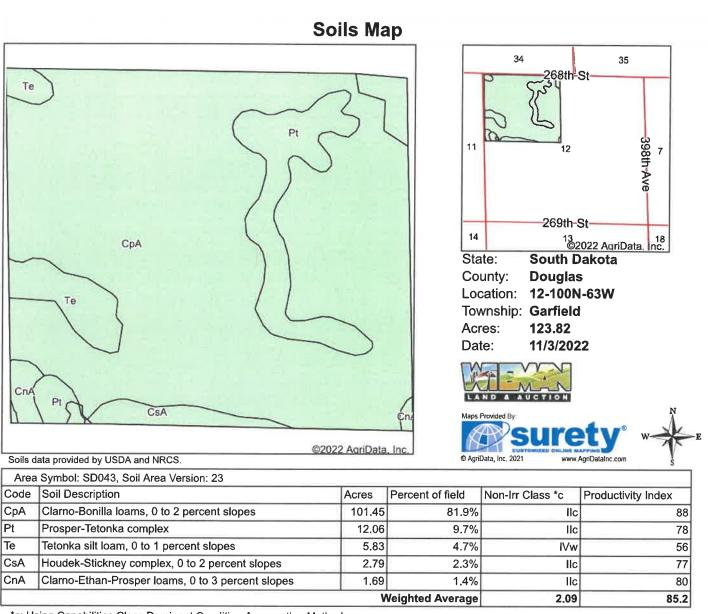
SHARES

2023 Program Year Map Created September 20, 2022

Farm 253

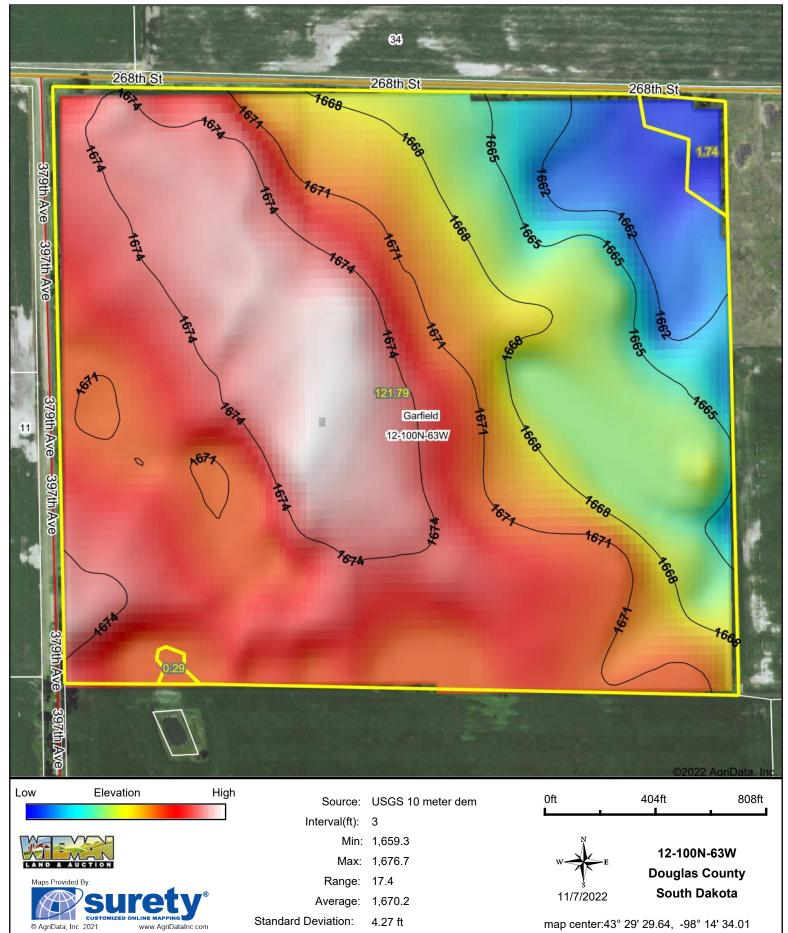
12-100N-63W-Douglas

United States Department of Agriculture (USDA) Fam Service Agency (FSA) maps are for FSA Program administration only. This map does not represent a legal survey or reflect actual ownership; rather it depicts the information provided directly from the producer and/or National Agricultural Imagery Program (NAIP) imagery. The producer accepts the data 'as is' and assumes all risks associated with its use. USDA-FSA assumes no responsibility for actual or consequential damage incurred as a result of any user's reliance on this data outside FSA Programs. Wetland identifiers do not represent the size, shape, or specific determination of the area. Refer to your original determination (CPA-026 and attached maps) for exact boundaries and determinations or contact USDA Natural Resources Conservation Service (NRCS).




*c: Using Capabilities Class Dominant Condition Aggregation Method

Topography Hillshade



Field borders provided by Farm Service Agency as of 5/21/2008.



SOUTH DAKOTA DOUGLAS

Form: FSA-156EZ

See Page 2 for non-discriminatory Statements.



United States Department of Agriculture Farm Service Agency

FARM: 253 Prepared: 11/3/22 9:10 AM CST Crop Year: 2023

Abbreviated 156 Farm Record

Operator Name	:	ELDER J HERMAN						
CRP Contract Number(s)	:	None						
Recon ID	:	None						
Transferred From	:	None						
ARCPLC G/I/F Eligibility	:	Eligible						
	19941		Farm Land	Data	States -	142012	SHOW DR	
	1							Number Of

Farmland	Cropland	DCP Cropland	WBP	WRP	CRP	GRP	Sugarcane	Farm Status	Number Of Tracts
123.82	121.79	121.79	0.00	0.00	0.00	0.00	0.00	Active	1
State Conservation	Other Conservation	Effective DCP Cropland	Double	Cropped	MPL	Acre Election	EWP	DCP Ag.Rel. Activity	Broken From Native Sod
0.00	0.00	121.79	0.0	00	0.00		0.00	0.00	0.00

	Crop Election Choice	
ARC Individual	ARC County	Price Loss Coverage
None	CORN, SOYBN	None

DCP Crop Data					
Crop Name	Base Acres	CCC-505 CRP Reduction Acres	PLC Yield	HIP	
Corn	83.80	0.00	144	0	
Soybeans	37.90	0.00	32	0	
TOTAL	121.70	0.00			

NOTES				
	_			
Tract Number	:	1414		
Description	:	NW4 12-100-63 EXCEPT EAST 7 RODS		
FSA Physical Location	:	SOUTH DAKOTA/DOUGLAS		
ANSI Physical Location	:	SOUTH DAKOTA/DOUGLAS		
BIA Unit Range Number	:			
HEL Status	:	NHEL: No agricultural commodity planted on undetermined fields		
Wetland Status	:	Tract contains a wetland or farmed wetland		
WL Violations	:	None		
Owners	:	ALEXANDRA K ADAMS, RANDY L MEINKE, CRAIG A MEINKE, NANCY E MEINKE		
Other Producers	:	None		

- Recon ID
- : None

	the share way		Tract Land Dat	а			
Farm Land	Cropland	DCP Cropland	WBP	WRP	CRP	GRP	Sugarcane
123.82	121.79	121.79	0.00	0.00	0.00	0.00	0.00
State Conservation	Other Conservation	Effective DCP Cropland	Double Cropped	MPL	EWP	DCP Ag. Rel Activity	Broken From Native Sod
0.00	0.00	121.79	0.00	0.00	0.00	0.00	0.00

DCP Crop Data				
Crop Name	Base Acres	CCC-505 CRP Reduction Acres	PLC Yield	
Corn	83.80	0.00	144	

SOUTH DAKOTA DOUGLAS

Form: FSA-156EZ



United States Department of Agriculture Farm Service Agency FARM: 253 Prepared: 11/3/22 9:10 AM CST Crop Year: 2023

Abbreviated 156 Farm Record

oybeans	37.90	0.00	32
OTAL	121.70	0.00	
	NOTE	S	

In accordance with Federal civil rights law and U.S. Department of Agriculture (USDA) civil rights regulations and policies, the USDA, its Agencies, offices, and employees, and institutions participating in or administering USDA programs are prohibited from discriminating based on race, color, national origin, religion, sex, gender identity (including gender expression), sexual orientation, disability, age, marital status, family/parental status, income derived from a public assistance program, political beliefs, or reprisal or retaliation for prior civil rights activity, in any program or activity conducted or funded by USDA (not all bases apply to all programs). Remedies and complaint filing deadlines vary by program or incident.

Persons with disabilities who require alternative means of communication for program information (e.g., Braille, large print, audiotape, American Sign Language, etc.) should contact the responsible Agency or USDA's TARGET Center at (202) 720-2600 (voice and TTY) or contact USDA through the Federal Relay Service at (800) 877-8339. Additionally, program information may be made available in languages other than English.

To file a program discrimination complaint, complete the USDA Program Discrimination Complaint Form, AD-3027, found online at <u>http://www.ascr.usda.gov/complaint_filing_cust.html</u> and a ray USDA office or write a letter addressed to USDA and provide in the letter all of the information requested in the form. To request a copy of the complaint form, call (866) 632-9992. Submit your completed form or letter to USDA by: (1) mail: U.S. Department of Agriculture Office of the Assistant Secretary for Civil Rights 1400 Independence Avenue, SW Washington, D.C. 20250-9410; (2) fax: (202) 690-7442; or (3) e-mail: program.intake@usda.gov.







130.41 ACRES DOUGLAS COUNTY LAND

TUESDAY, NOVEMBER 29TH AT 10:30AM

Auction will be held at the Corsica City Hall Community Room at 355 E. Main St., Corsica, SD

268th St

TERMS: Cash sale with 10% nonrefundable downpayment the date of sale and the balance on December 30, 2022. Title will be passed by Warranty Deed. Title Insurance will be utilized with cost split 50/50 between buyer and seller. The closing fee will also be split 50/50 between buyer and sellers. Full possession for the 2023 crop year, but the new buyer will have to reimburse the former tenant (Elder Herman) \$1500. for 40 acres of winter wheat that was seeded. Sellers will pay the 2022 RE Taxes. Sold subject to confirmation by the owners. Wieman Land & Auction Co. and Hubner Auction & Realty are representing the sellers in this transaction.

"We Sell The Earth And Everything On It!"
800.251.3111 | Marion, SD | WiemanAuction.com
Wieman Land & Auction Inc., 44628 SD HWY 44, Marion SD 57043

